
PARKS VISION 2030 – MARICOPA COUNTY REGIONAL PARK SYSTEM PLAN

Continuing the Legacy



OUTLINE

- About Maricopa County Parks and Trails
- History and Importance of System Park Plans
- Maricopa County Vision 2030
- Parks Vision 2030 Overview
- Outreach Efforts
- Trends & Benchmarking
- Key Findings, Recommendations and Goals
- Next Steps









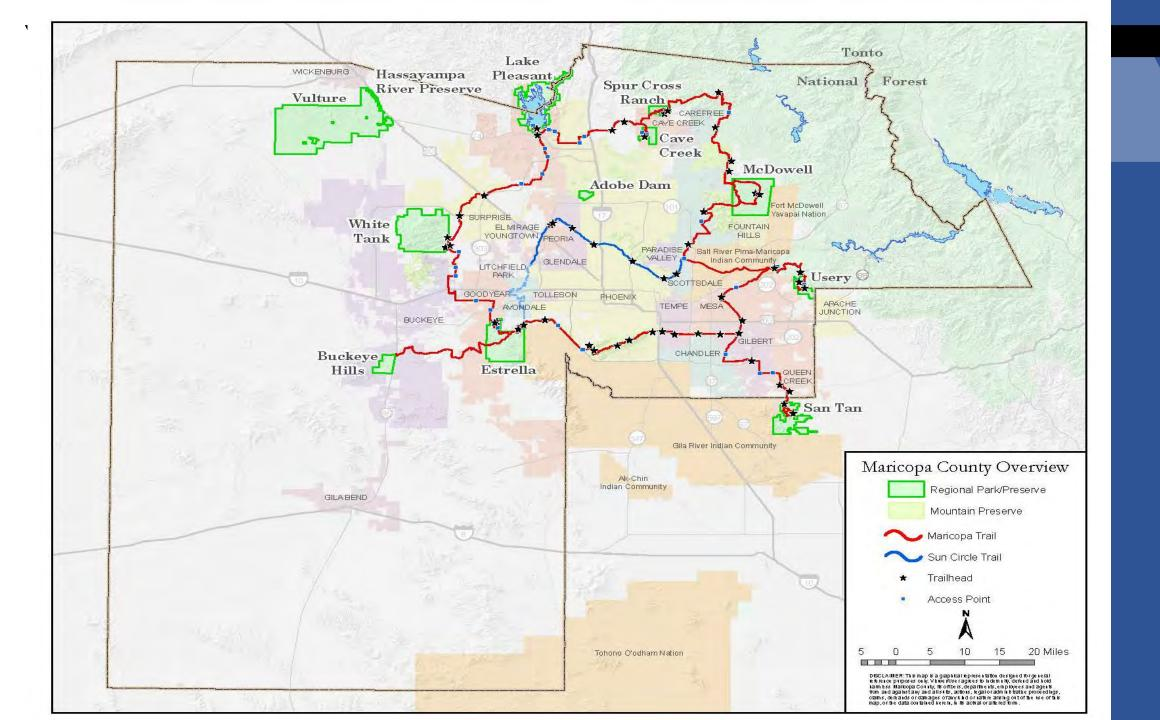
One of the largest regional park systems in the country with ~120,000 acres.

12 regional parks including:

- mountain parks
- the region's largest lake
- conservation areas
- education center
- major concession areas
- a new regional park under development

Outdoor recreation opportunities:

- campgrounds
- nature centers
- fishing and boating
- hundreds of miles of trails
- wildlife viewing
- and much more!

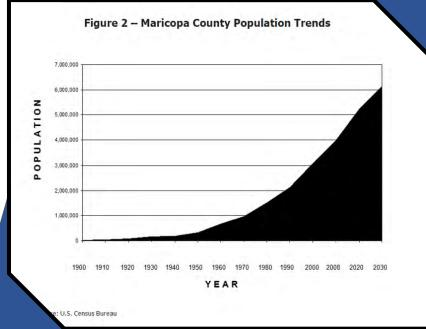


System Master Plan History

• 1965 Maricopa County Regional Parks System Plan

- 1953 First large regional park Estrella Mountain
- 1965 First regional park system plan adopted
- Focus on large, unspoiled mountain preserves
- Retreat from urban areas
- Activities passive in nature
- Recreation & Public Purposes (R&PP) Act of 1926






2009 Strategic Systems Master Plan

- 2009 Strategic Systems Master Plan
 - Internal operations including operations, maintenance and finances
 - Community needs and programs
 - Assessment of land and facilities
 - Implementation strategies were defined

Maricopa County Comprehensive Plan Vision 2030




2009 - MISSION & VISION







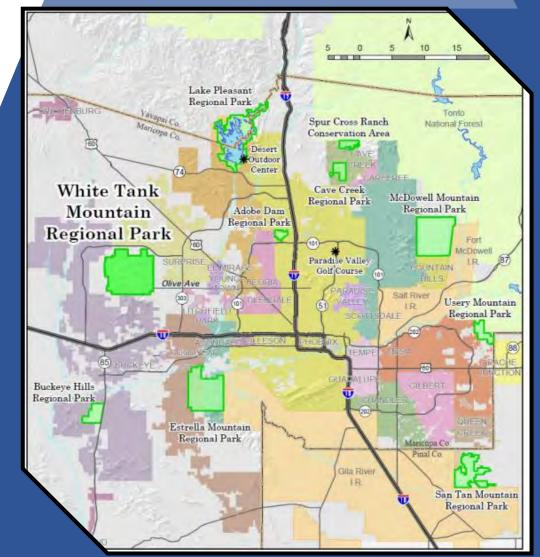
VISION: Our vision is to connect people with nature through regional parks, trails and programs, inspire an appreciation for the Sonoran desert beauty and natural open spaces, and create life-long positive memories.



MISSION: Our mission, through responsible stewardship, is to provide the quality parks, trails, programs, services and experiences that energize visitors and create life-long users and advocates.

PARKS VISION 2030 STRATEGIC SYSTEMS MASTER PLAN

- Focus on a larger regional system
- 10-to-50-year horizon
- Addresses growth, development pressures
- Identifies opportunities for new parkland, buffers to existing parks, expanded partnerships
- Address regional scale conservation measures to sustain a system of connected landscapes - "Continue the Legacy"



Vision

Maricopa County Park System Vision Statement

Dedicated to preserving a connected system of exceptional open spaces for future generations

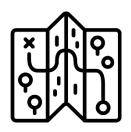
PARKS VISION 2030 IMPORTANCE OF A PARK SYSTEM MASTER PLAN



Protects and Conserves High Quality Natural Desert Places



Promotes Transparency, Engagement and Partnerships



Connects People and Nature Through Outdoor Recreation Opportunities

GREAT PARK SYSTEMS...



- Recreational benefits and opportunities health and wellness
- Economic opportunities
- Are guided by a compelling vision

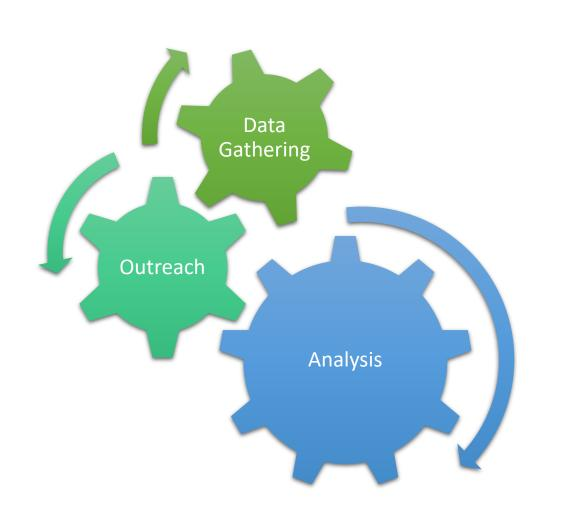








PARKS VISION 2030 PLANNING PROCESS



2019

Park Visitor Study Economic Impact Study Staff and Volunteer SWOT Analysis

<u>2020</u>

On-hold due to pandemic Executive Team

2021

Stakeholders
Executive Team
Staff
Public

2022

Stakeholder/Executive Preparing Draft Plan

REASONS FOR VISITING

Maricopa County Park visitors rank their Satisfaction with Parks as "Extremely High".

TOP FIVE REASONS



1. Observe the scenic beauty



2. Enjoy physical exercise



3. Experience the open space

TOP FIVE REASONS



4. Improve my physical health



5. Relax

IMPORTANCE AND PERFORMANCE OF FACILITIES




FACILITIES - Importance

- 1. trails
- 2. trail signs
- 3. restrooms
- 4. parking availability
- 5. directional signs



FACILITIES - Performance

- 1. boat ramps
- 2. nature/visitor center
- parking availability
- 4. primary trails
- 5. park campsites



More than 75% of Maricopa County Park visitors agree or strongly agree more regional parks are needed.

2019 ECONOMIC IMPACT STUDY



For every \$1 spent in the parks There is a regional economic benefit of \$4.85



Staff SWOT Analysis Workshop

Strengths

- Natural resources and
- Location
- Staff and volunteers

Weaknesses

- Limited law enforceme
- Budgets and funding
- Aging infrastructure



PLAN ELEMENTS

Balancing People and Place



COMMUNITY HEALTH AND WELL-BEING



PRESERVING REGIONAL NATURAL HERITAGE

PEOPLE





QUALITY OF LIFE, AND THE NEW ECONOMY QUALITY REGIONAL SYSTEM OF PARKS, OPEN SPACES, AND TRAILS

SUSTAINING AND MAINTAINING PARK RESOURCES

PLACE





EXCEPTIONAL VISITOR EXPERIENCES

CONNECTED LANDSCAPES AND TRAILS



Manicopa County
Parks and Recreation Department
www.manicopacountyparks.net

2020 Survey Attitudes and Opinions About Environmental Issues in Arizona

- 98% of Arizona voters indicated that "parks, preserves, forests and open spaces" are important.
- 87% of Arizona voters indicated that environmental issues facing Arizona are either "very serious" or "serious" up from 81% in 2017.







The Arizona We Want: The Decade Ahead Insights from the 2020 Gallup Arizona Survey

- 92% of Arizonans think it's important to preserve and protect Arizona's rivers, natural areas, and wildlife.*
- 82% think it's important to protect and expand open spaces for parks and recreation.*
- 75% think it's important to reduce the heat island in our urban areas by planting trees and creating cooler outdoor walkways.



GALLUP[®]

The Arizona We Want: The Decade Ahead

Insights from the 2020 Gallup Arizona Survey & An Action Agenda for Arizona's Future

Maricopa County Parks and Open Space Stakeholders
August 2, 2021
Presented by: Ian Dowdy, AICP
Director, Strategic Data Initiatives

^{**} The Arizona We Want: The Decade Ahead, 2021, Center for the Future of Arizona, page 50

2021 - STAKEHOLDER FOCUS GROUPS BY

REGION



Agencies/Org. Cities White Tank Mtn

Wickenburg Conservancy Surprise

Peoria BLM Glendale USFS El Mirage **BOR** Youngtown CAP **AGFD** Buckeye

State Land

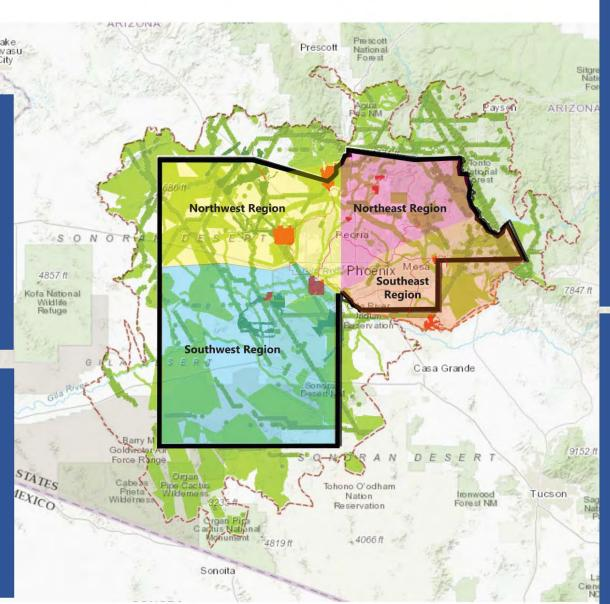
Southwest Region

Agencies/Org. **Cities**

Buckeye Gila River Indian Community

Goodyear Avondale NPS Litchfield Park BLM Gila Bend **AGFD**

Tolleson State Land



Northeast Region

Agencies/Org. **Cities** Fort McDowell Yavapai Phoenix Nation Carefree Cave Creek **Fountain Hills**

Scottsdale Guadalupe Paradise Valley Salt River Pima-Maricopa Indian Community Yavapai County McDowell Sonoran

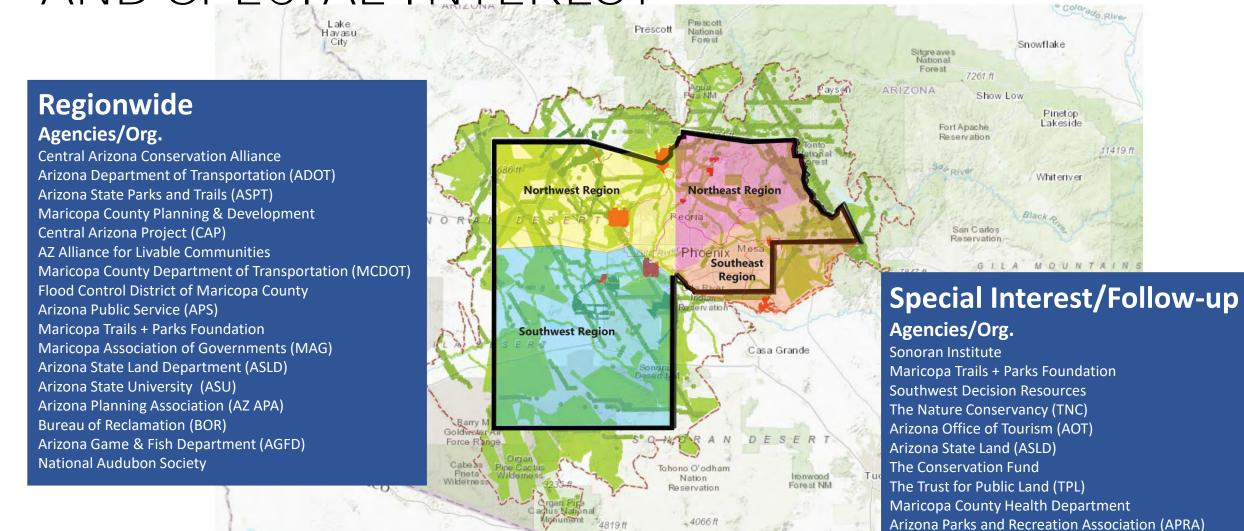
Conservancy USFS **BOR** CAP SRP **AGFD** State Land

State Land

Southeast Region

Agencies/Org. **Cities** Phoenix **Pinal County** Gila River Indian Mesa Gilbert Community **Queen Creek** USFS **BOR Apache Junction** CAP Tempe **SRP** Chandler **AGFD**

2021 STAKEHOLDER - REGIONWIDE AND SPECIAL INTEREST



Greater Phoenix Chamber of Commerce

1. Improving Existing Regional Parks

- Trail Connections to Regional Parks
- Edge pressures on regional parks and open space
- Additional Access Points

2. Responding to Population Growth and Increased Visitation

- Future Regional Park Areas for Expansion
- Identifying/Acquiring Lands for Future Regional Open Space
- Epic Outdoor Adventures

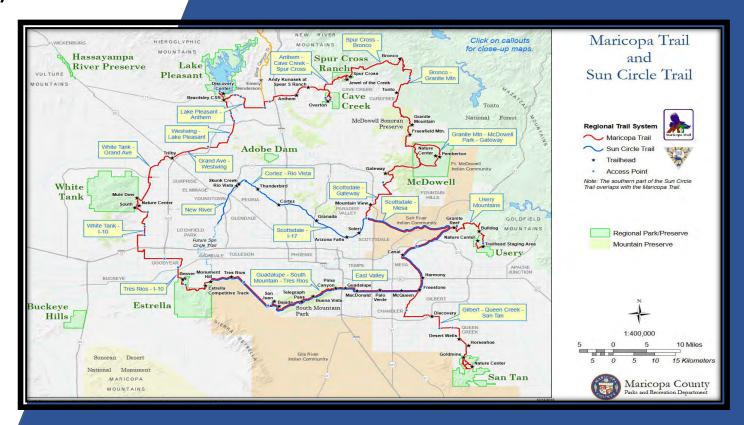


3. Improving Regional Connectivity for Wildlife and People

- Regional Recreation Connectivity
- Wildlife Connectivity
- Trails throughout the Region
- Maricopa Trail
- River Corridors







4. Addressing Priority Concerns & Challenges

- Urban Interface Areas
- Increased Use
- Organization Resources
- Development Impacts
- Land Ownership
- Priorities of Organization Missions
- Environmental Stewardship and Public Knowledge on Conservation
- Community Preferences
- Inclusion and Equity
- Funding





5. Improving Communication, Collaboration and Coordination

- Working Group Development on Partnerships & Funding
- Focus on Community Health and Well-being
- Creating Mechanism to Sustain a System of Parks, Trails and Open Spaces



Outreach Feedback Form Results Ranking Major Focus Group Themes

5. How important are the major themes from the					
focus groups to MCPRD on a scale of 1 (not					
important) to 5 (very important)	Executive	Stakeholder	Staff	TOTAL	TOTAL %
Wildlife Connectivity	4.61	4.53	4.47	4.54	90.7%
Identifying/Acquiring Lands for Protection, including					
park buffers	4.61	4.47	4.18	4.42	88.4%
Improvements to Existing Regional Parks	4.00	4.05	4.4	4.15	83.0%
Future Areas of Expansion of Regional Parks	4.50	4.25	3.7	4.15	83.0%
Developing a regional work group dedicated to park					
and recreation partnerships and funding	4.16	4.38	3.8	4.11	82.3%
Infill/River Corridors	4.22	4.05	3.73	4.00	80.0%
Trails in Existing Parks	3.89	3.87	4	3.92	78.4%
Regional Recreation Connectivity	4.05	4.13	3.3	3.83	76.5%
Maricopa Trail	4.11	3.85	3.45	3.80	76.1%
Trail Connections to Regional Parks	3.67	4.18	3.38	3.74	74.9%
Additional Access Points at Parks	2.94	3.49	3.15	3.19	63.9%

PUBLIC OUTREACH

- Flyers in Parks
- Ads on Social Media (Facebook, Nextdoor)
- Stakeholder networks
- Annual pass holders
- Website
- Contact List
- About the Project Video
- Virtual Public Meetings



Miley, ¿quieres que haga una pregunta y luego seguida de la siguiente



PUBLIC OUTREACH FEEDBACK FORM

- Open from November 8, 2021 December 31, 2021
 - 1,400 responses to English survey
 - 20 responses to Spanish survey
 - TOTAL = 1,420 Responses
- Public Contact List
 - 190 SurveyMonkey Sign Up Form on Website
 - 168 Public Meeting Registration
 - 473 Public Outreach Feedback Form
 - TOTAL = 831 Public Contact List



Parks Vision 2030 Public Outreach

Introduction

The Maricopa County Parks and Recreation Department is seeking the community's input to help guide priorities for the parks system as part of the **Parks Vision 2030** plan.

This plan will outline the long-range vision for the park system.

The feedback form should take less than 15 minutes to complete.

At the end of the form you will be given the option to enter into a drawing for five Maricopa County Regional Park day-use entry passes.

Parks Vision 2030 Public Outreach Feedback Form

93.4% agree that Access to regional parks, natural areas, and trails is important to my health and well-being.

95.5% agree that Wildlife corridors and open space are important to protect for the health of the ecosystem now and in the future.

86.4% agree that **Restoration of the river corridors throughout metropolitan Phoenix is important to provide increased public access to nature.**

92.9% agree that Natural resource conservation efforts to protect native plants and animals throughout the park system and Maricopa County is important.

87.8% agree that Increased funding to provide for expanded regional park, recreation, trail, and open space opportunities is important

How would you allocate \$100 to support the Maricopa County Parks?



